Unit 4 POLITICAL

Patterns and Processes



APHuG Exam Review

4.1 Introduction to Political Geography

I can define the different types of political entities for world political maps and I can identify a contemporary example of political entities.



Identify examples on the map above: Nation, nation-state, stateless nation, multinational state, multi state nation, autonomous region, semi-autonomous region, American Indian reservation

4.2 Political Processes

I can explain the processes that have shaped contemporary political geography and have influenced contemporary political boundaries.









4.4 Defining Political Boundaries

I can define political boundaries used by geographers.





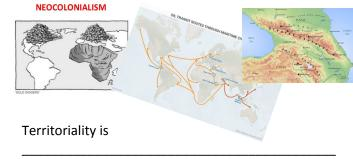


R, S, S, A, G, C OLD FORCED AFTER BEFORE

> REGULAR THEREFORE

I can describe the concepts of political power and territoriality as used by geographers.

4.3 Political Power and Territoriality




4.5 Function of Political Boundaries



Boundaries are defined like______,
delimited like ______, and demarcated
like ______.





4.6 Internal Boundaries



I can explain the nature and function of international and internal boundaries.

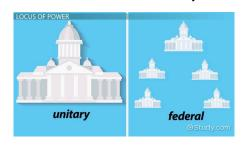
4.9 Challenges to Sovereignty

I can explain how political, economic, cultural, and technological changes challenge state sovereignty.



Who's Who of Supranational Organizations

4.7 Forms of Governance I can define federal and unitary states.



power vs. power

THANK YOU



4.8 Defining Devolutionary Factors

I can define factors that lead to the devolution of states.

4.10 Consequences of Centrifugal and Centripetal forces

I can explain how the concepts of centrifugal and centripetal forces apply at the state scale.









Centripetal Forces Hold a State Together

